



Planning Committee

Thu 13 Feb 2025 7.00 pm

Oakenshaw Community Centre, Castleditch Lane, B98 7YB



If you have any queries on this Agenda please contact

Gavin Day Democratic Services Officer

Town Hall, Walter Stranz Square, Redditch, B98 8AH Tel: (01527) 64252 (Ext. 3304) e.mail: gavin.day@bromsgroveandredditch.gov.uk



Planning

Thursday, 13th February, 2025

7.00 pm

Oakenshaw Community Centre

Agenda

Membership:

Cllrs: Andrew Fry (Chair)

Bill Hartnett William Boyd (Vice-Chair) Sid Khan Juma Begum David Munro Brandon Clayton Jen Snape

Claire Davies

5. Application 23/01388/FUL - 131-135 Birchfield Road, Redditch, Worcestershire, B97 4LE (Pages 5 - 18)

- 6. Application 24/01242/S106A - 2 Grove Street, Redditch, Worcestershire, B98 8DX (Pages 19 - 24)
- 7. Application 24/01338/FUL - Land at Church Green East, Redditch (Pages 25 - 30)



23/01388/FUL

131 - 135 Birchfield Road, Redditch, Worcestershire, B97 4LE

Demolition and construction of a convenience store and associated car parking

Recommendation: Minded to GRANT, delegated powers

Location Plan



Aerial View



Site Layout

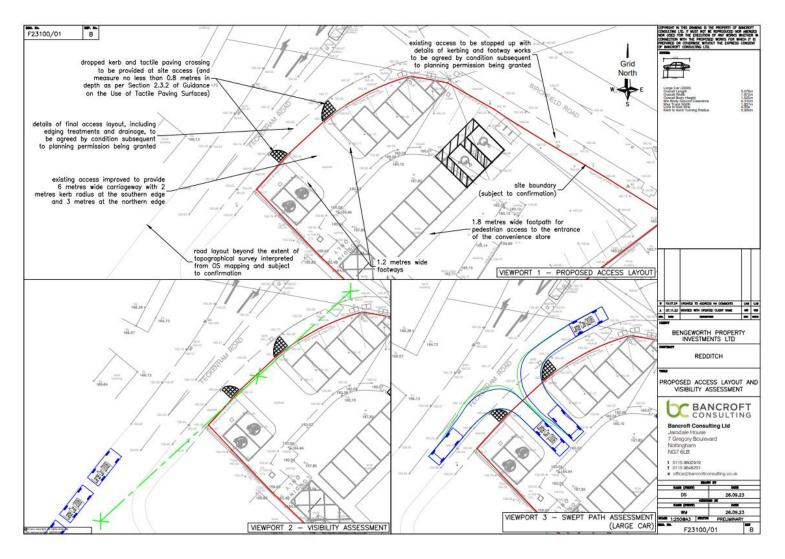


Existing Use Class E site layout & Proposed Use Class E layout

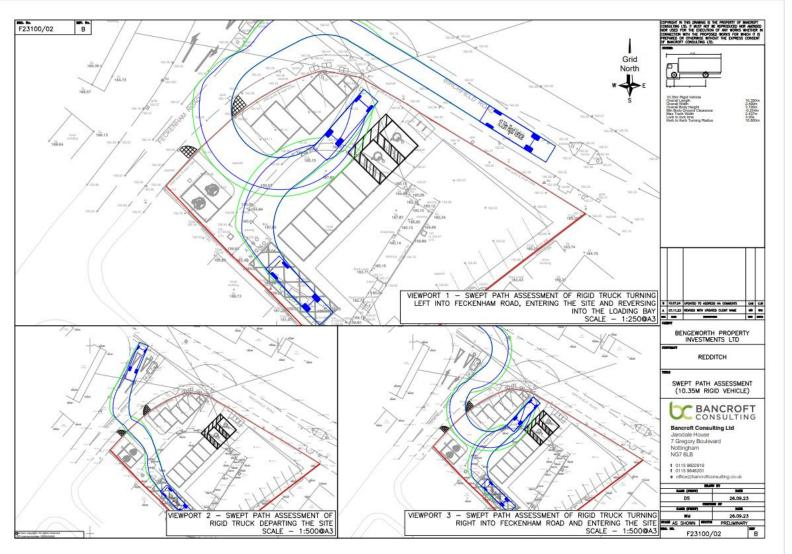




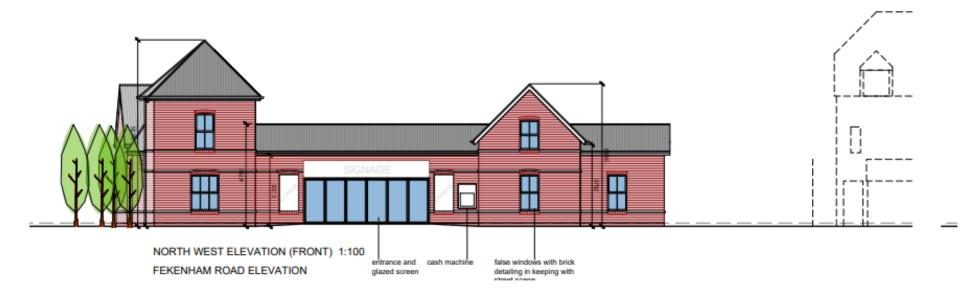
Access layout and visibility assessment



Swept path analysis: Rigid truck



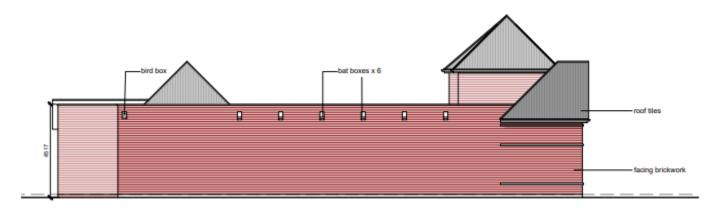
Elevations



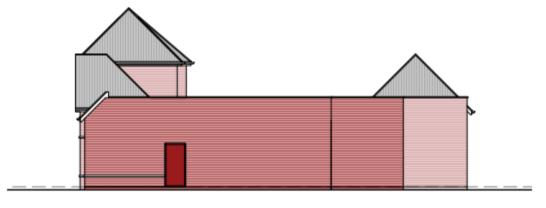


5

Elevations



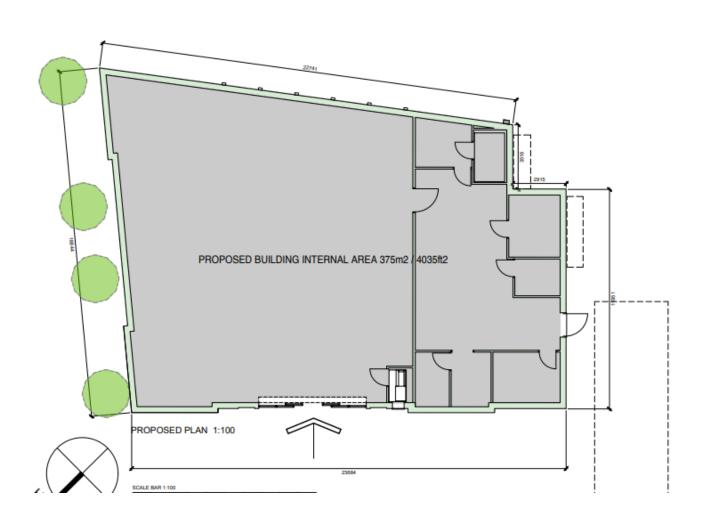
SOUTH EAST ELEVATION (REAR) 1:100

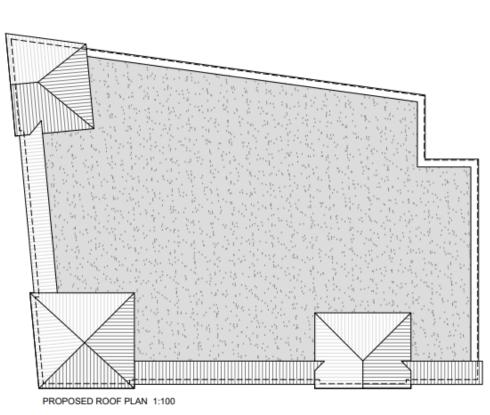


SOUTH WEST ELEVATION (SIDE) 1:100



Floor Plans





Page 14

Agenda Iter

Landscaping Proposals

Proposed Hard Landscaping



Black Macadam



Concrete Block Paving



Gravel Maintenance Strip

Proposed Boundary Treatments



Existing 1.8m High Closeboard Timber Fence



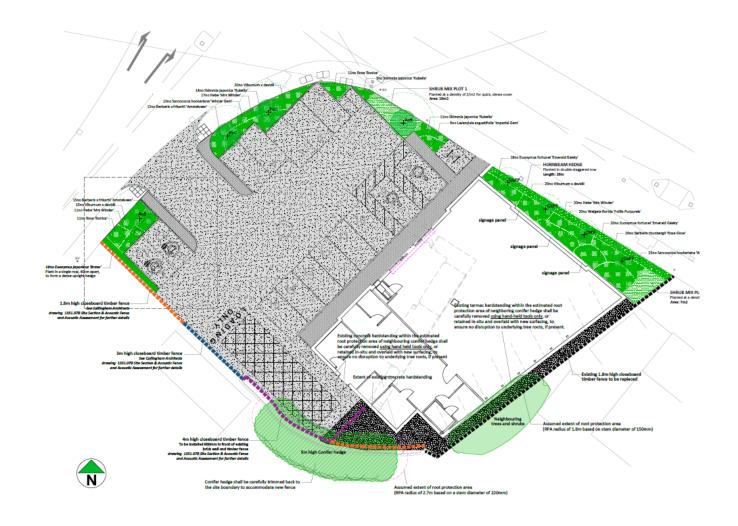
Proposed 1.8m High Closeboard Timber Fence



Proposed 3m High Closeboard Timber Fence



Proposed 4m High Closeboard Timber Fence



Site Photos











5

Site Photos





Site boundary to Archer Terrace including existing conifers





This page is intentionally left blank

Page 19

24/01242/S106A

2 Grove Street, Redditch, B98 0FH

Removal of Section 106 Agreement dated 29.03.2005 and attached to Planning Permission 2004/066/FUL

Recommendation: Grant

Site Location







View of 2 Grove Street (right hand side)



View from Alcester Street




Existing car park





Implemented subway improvement works



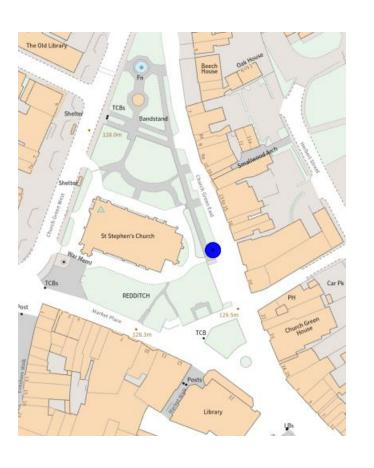
24/01338/FUL

Land At
Church Green East
Redditch


Erection of CCTV Camera and steel column

Recommendation: Approval


Site Location Plan



Aerial Photograph of Site

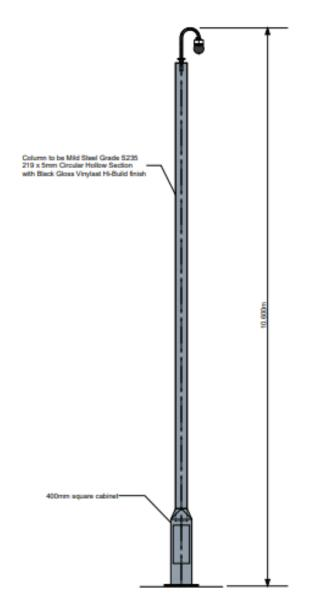


Street View





Camera Details



10.6 metres in height

40 cm square cabinet

Existing Cameras



Top of Prospect Hill



Mercian Square